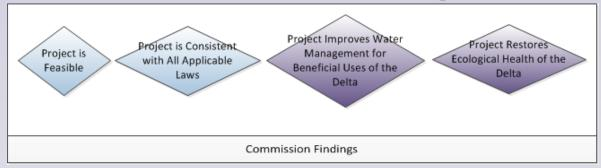


California Water Commission Water Storage Investment Program Modeling as a Tool for Water Resources Planning and Decision Making

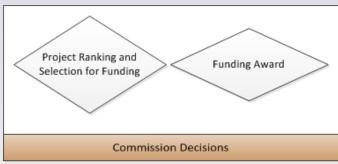


Commission Findings and Decisions

Commission Findings (Statute)



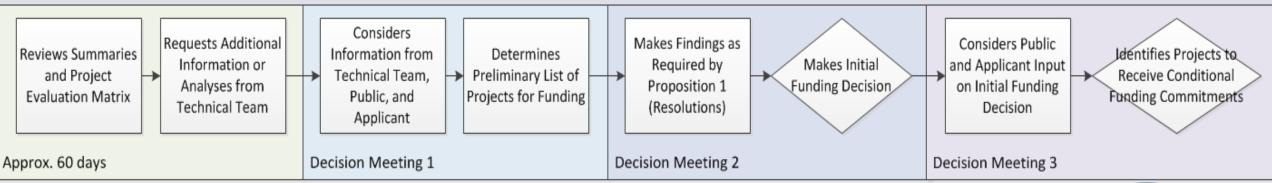
Commission Decisions (Regulations)





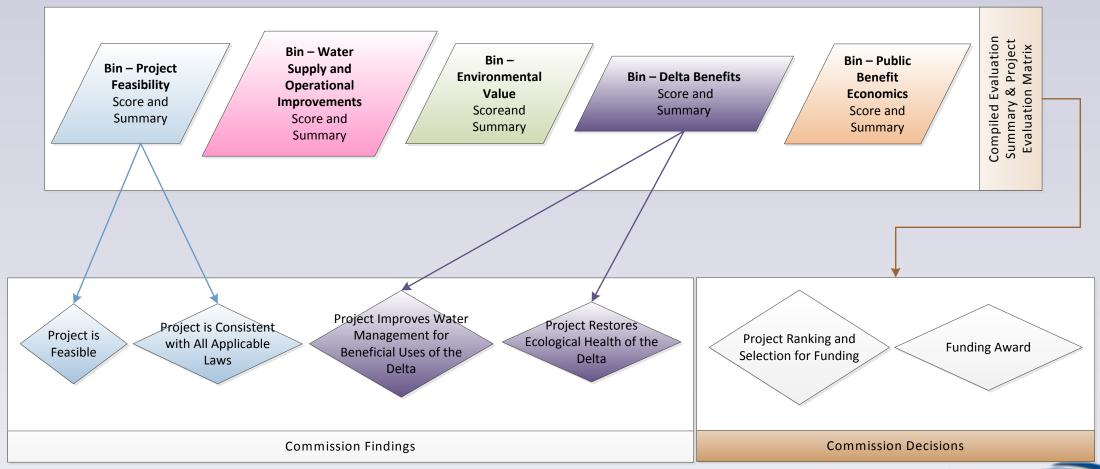
How/When Will Decisions be Made?

- Decisions will be informed by the technical review process and comments made by the public or applicants during Commission meetings
- o The Commission:

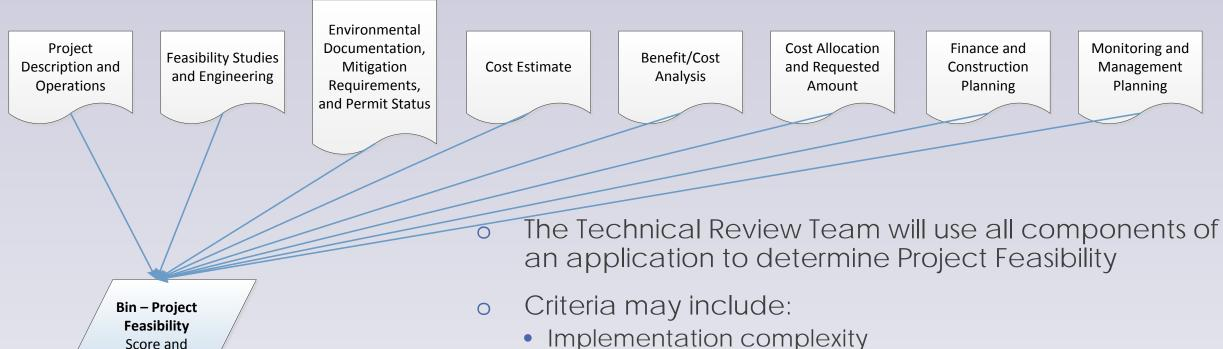




How Will the Decisions Be Informed?



What Informs Project Feasibility?



- Implementation complexity
 - Engineering and technical feasibility
 - **Environmental feasibility**
 - Economic feasibility
 - Financial feasibility



Summary

What Informs Water Supply and Operational Improvements?

Project
Description and
Operations

Feasibility Studies and Engineering

Environmental
Documentation,
Mitigation
Requirements,
and Permit Status

Cost Estimate

Benefit/Cost Analysis Cost Allocation and Requested Amount Finance and Construction Planning Monitoring and Management Planning

Bin – Water Supply and Operational Improvements Score and Summary

- Criteria may include:
 - Water supply reliability



What Informs Environmental Value?

Project
Description and
Operations

Feasibility Studies and Engineering

Environmental
Documentation,
Mitigation
Requirements,
and Permit Status

Cost Estimate

Benefit/Cost Analysis Cost Allocation and Requested Amount Finance and Construction Planning

Monitoring and Management Planning

Bin –
Environmental
Value
Score and
Summary

Criteria may include:

- Ecosystem REV
- Water quality REV



What Informs Delta and Delta **Tributaries Ecosystem Improvements?**

Environmental Project Cost Allocation Monitoring and Documentation, Finance and **Feasibility Studies** Benefit/Cost Description and Mitigation and Requested Management Cost Estimate Construction and Engineering **Analysis** Requirements, **Operations Planning** Planning Amount and Permit Status Criteria may include: Bin - Delta Benefits

> Score and Summary

- Restoration of ecological health of the Delta
- Water management for beneficial uses of the Delta



What Informs Public Benefit Economics?

Project
Description and
Operations

Feasibility Studies and Engineering

Environmental
Documentation,
Mitigation
Requirements,
and Permit Status

Cost Estimate

Benefit/Cost Analysis Cost Allocation and Requested Amount

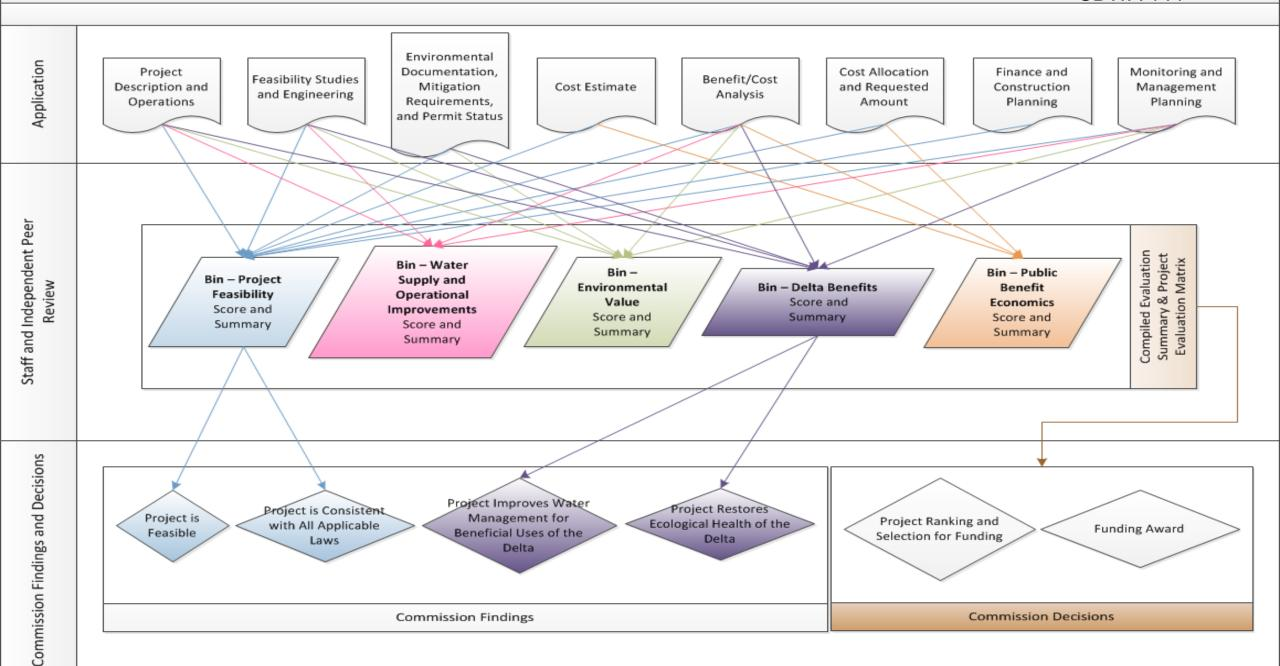
Finance and Construction Planning

Monitoring and Management Planning

- o Criteria may include:
 - Cost effectiveness
 - Return on investment

Bin – Public Benefit Economics Score and Summary





Modeling as a Tool to Support WSIP Decision-making



Modeling as a Tool for Decision-

- o Disclaimer:
 - I am not a modeler
 - I have not played a modeler on TV
 - I did not sleep at a Holiday Inn Express last night
- But, I have used model results to make water resources planning decisions



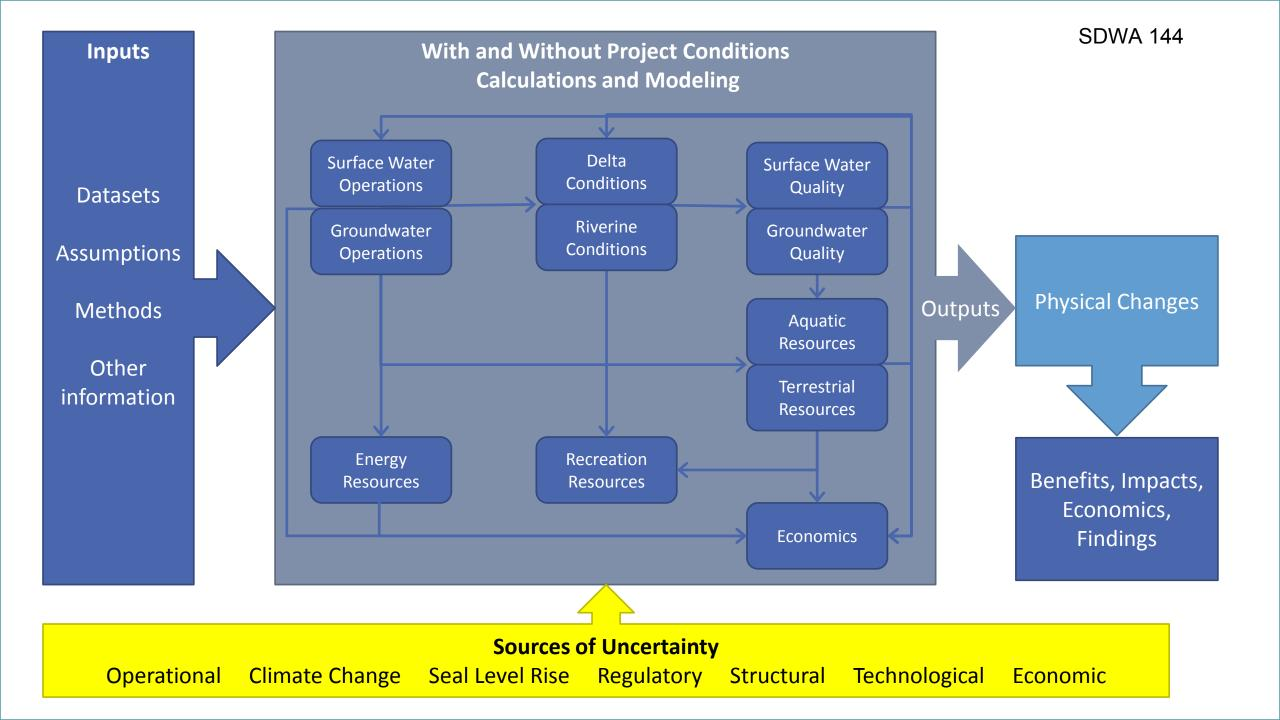
Modeling as a Tool

- Models may be used at many points in the water resources planning process to inform decisions
- Models will be very important to project applicants to quantify the benefits (physical and monetary) and the Commission for making go/no-go decisions for projects
- All models have limitations all models require assumptions and are only as good as the data entered
- Extent and detail of modeling must be appropriate to the project, level-of-detail, and the decision to be made

A Variety of Models Could Be Used at Most Steps

- 1. Define without-project future conditions
- 2. Define with-project future conditions
- 3. Calculate physical, chemical, and biological changes
- 4. Monetize the value of project benefits
- 5. Estimate the project costs
- 6. Compare benefits and costs
- 7. Allocate costs to beneficiaries
- 8. Evaluate sources of uncertainty





Defining Future Conditions

- What are the characteristics of the watershed/water system?
- What are the problems, needs, and opportunities?
- How do conditions change in the future?
 - Regulatory requirements
 - Population
 - Water demands
 - Land use
 - Infrastructure
 - Climate



Defining Future Conditions (cont'd)

- Analyses may include:
 - Hydrologic and hydraulic analysis, including system operations
 - Delta hydraulic/hydrodynamics analysis
 - Climate change and sea level rise analysis
 - Resource-specific analysis (water quality/temperature, species/habitat, energy, etc.)
- Most models used must be ran at least twice
 - 1. Without-project conditions
 - 2. With-project condition

Changes = With-project minus Without-project conditions



Defining Future Conditions (cont'd)

- Models must be appropriate to the project type, size, area of influence, available data, decision, etc.
 - For example, projects that may result in potential changes in SWP and CVP operations would require an applicant to expand the study area for analysis to include these watersheds/regions
 - CalSim II represents the best available planning model for the CVP and SWP system operations



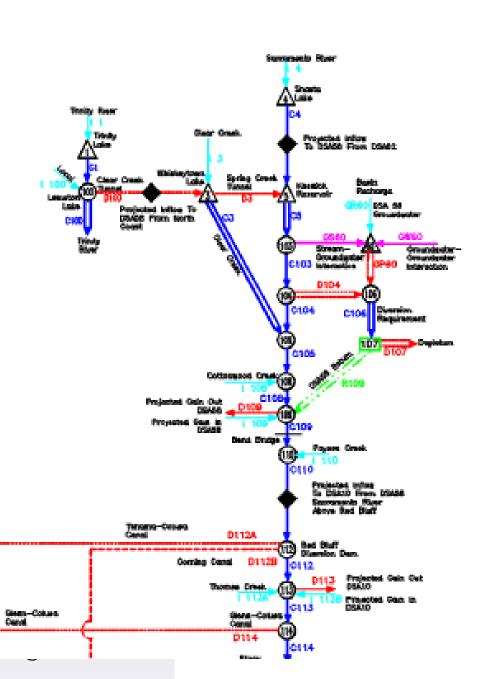
CalSim II Primer

- CalSim II is a reservoir-river basin planning model developed by DWR and Reclamation to simulate the operation of the CVP and SWP over a range of different hydrologic conditions
- CalSim II model geographic areas include Sacramento Valley, San Joaquin Valley, Delta, Upper Trinity, and delivery locations for SWP and CVP contractors



CalSi

Sacrament









Water Storage Invest

CalSim II Primer (cont'd)

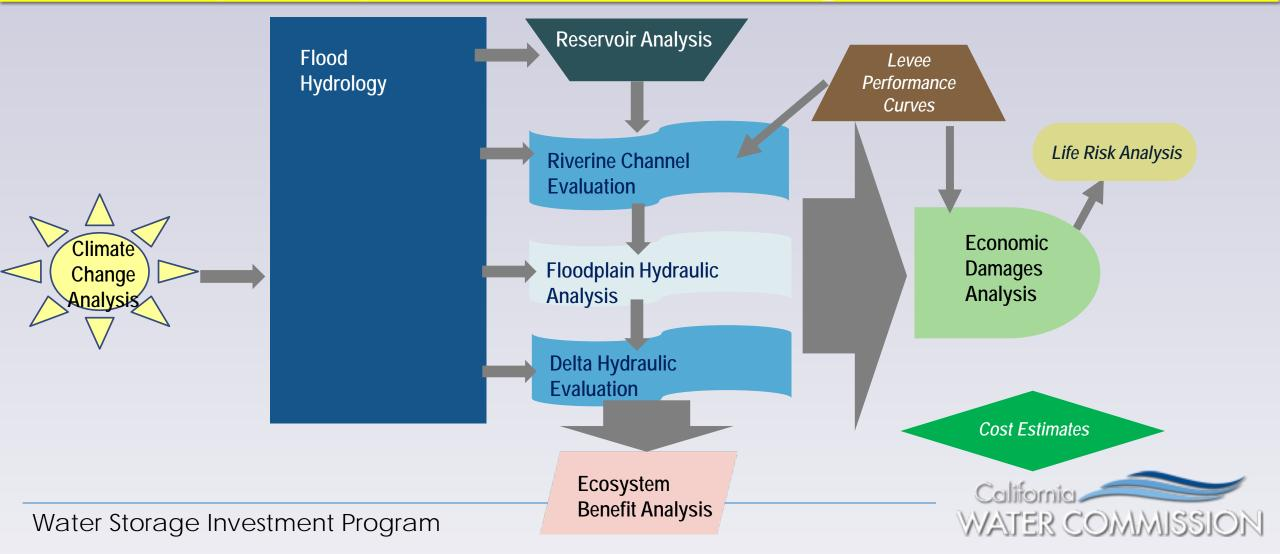
- Inputs to CalSim II include hydrology, facilities, regulatory requirements, and operations criteria.
- CalSim II produces outputs for river flows and diversions, reservoir storage and releases, Delta flows and exports, Delta inflow and outflow, deliveries to project and non-project users, and controls on project operations



CalSim II is only part of the equation, and only for some applicants

- CalSim II output provides the basis for multiple other hydrologic, hydrodynamic, biological, and economic models and analyses.
 CalSim II results feed into other models.
- The CalSim II simulates the operations on a monthly time-step.
 Results are:
 - Intended to be used for comparative analysis (without-project vs. withproject)
 - Not intended to provide absolute predictions
 - Indicative of real-time operations, but do not match specific real-time observations.
 - Other analyses require more specific daily time-step information (i.e., flood analysis)
- CalSim II does not provide specific results for public benefits

Flood Control Example – Each step requires "modeling"



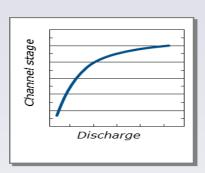
Flood Control Example – Types of Tools and Models

Damage

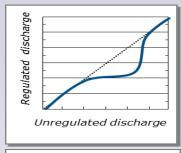


Unregulated flow frequency curve - *PeakFQ*, *HMS*, *RAS*

Unregulated-Regulated transform, Regulated flow frequency curve - ResSIM, RAS, IPAST



Flow-Stage relationship - RAS



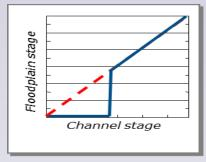




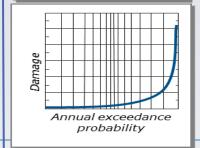
Levee performance curves - NULE/ULE

Interior-Exterior relationships -

FLO-2D



Stage-damage curves & Flood damage frequency curve - *FDA*



Floodplain stage



Water Storage Investment Program

Summary

- Models are tools for use by decision-makers, unfortunately they are not crystal balls
- There are models for all types of analyses and for a variety of purposes
- There is not "one model to rule them all"





This Variety and Complexity Requires...

- The ability of the applicant to choose tools appropriate to their analysis (e.g., specific to their project type, location, benefit portfolio, available data, etc.)
- Significant documentation and justification to be provided by the applicant
- A large enough review team with knowledge in the affected resource areas
- Dashboard information for Commission decisionmaking



Questions?

